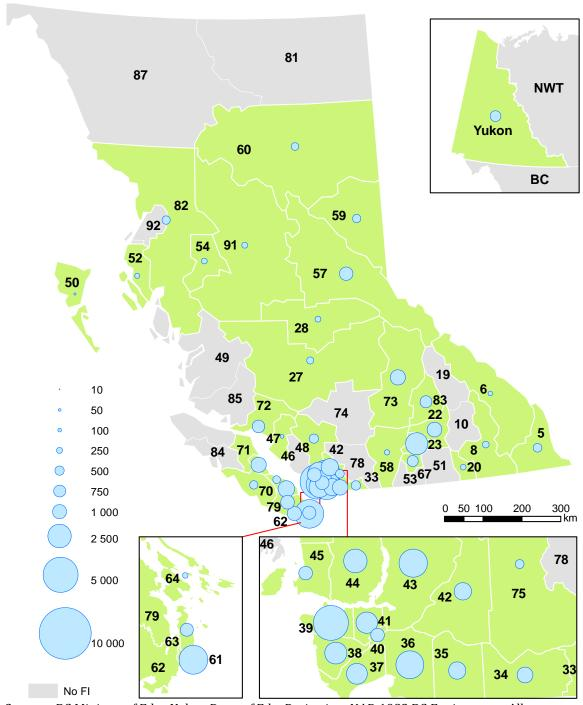
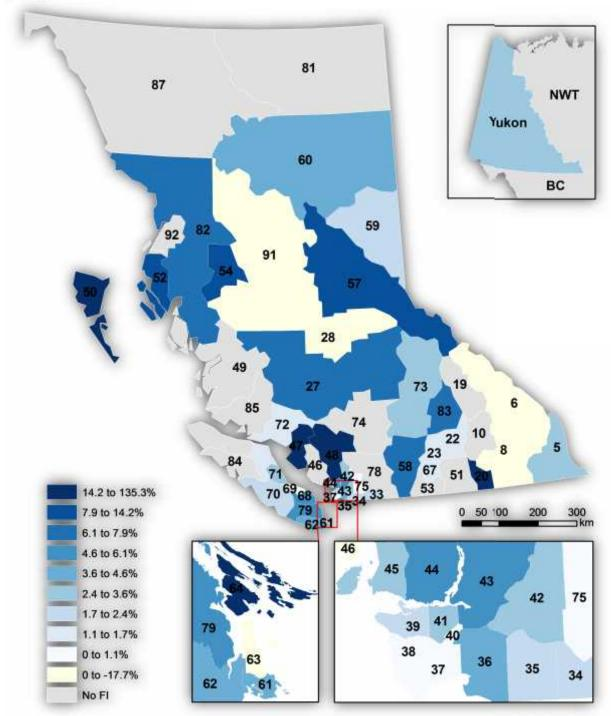
Figure 1. Total French Immersion Enrolment (2013/14). Labels indicate school district numbers. Please refer to Appendix C for school district names.



Sources: BC Ministry of Edu., Yukon Dept. of Edu. Projection: NAD 1983 BC Environment Albers. Note: The circles are placed in the centre of each SD, not on the largest city.

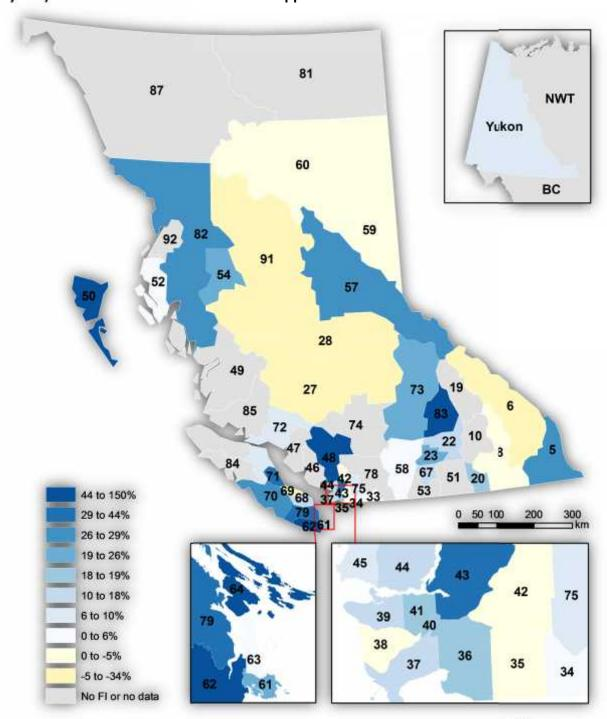
Note: Actual FI enrolment numbers may be higher than reported due to possible missing data.

Figure 2. Percentage Change in French Immersion Enrolment (2012/13 - 2013/14, 2 years). Labels indicate SD numbers. See Appendix C for SD names.



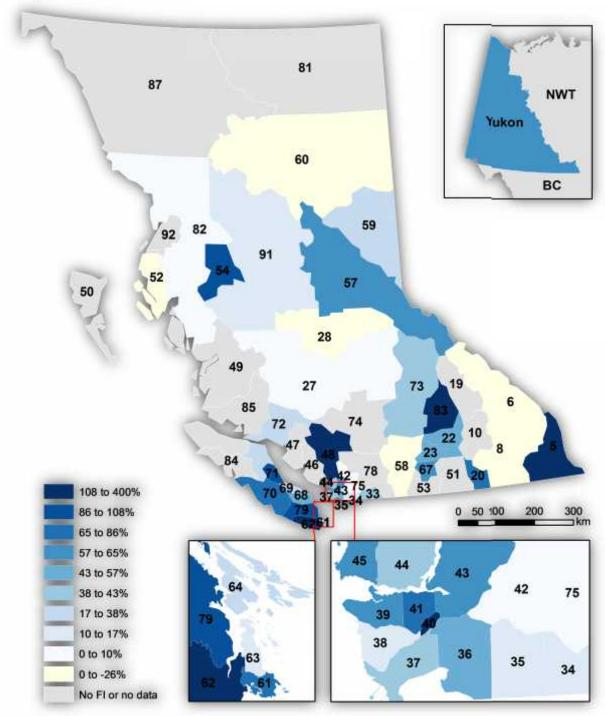
Sources: BC Ministry of Edu., Yukon Dept. of Edu. Projection: NAD 1983 BC Environment Albers. Note: Actual FI enrolment numbers may be higher than reported due to possible missing data.

Figure 3. Percentage Change in French Immersion Enrolment (2008/09 - 2013/14, 6 years). Labels indicate SD numbers. See Appendix C for SD names.



Sources: BC Ministry of Edu., Yukon Dept. of Edu. Projection: NAD 1983 BC Environment Albers. Note: Actual FI enrolment numbers may be higher than reported due to possible missing data.

Figure 4. Percentage Change in French Immersion Enrolment (2003/04 - 2013/14, 11 Years). Labels indicate SD numbers. See Appendix C for SD names.



Sources: BC Ministry of Edu., Yukon Dept. of Edu. Projection: NAD 1983 BC Environment Albers. Note: Actual FI enrolment numbers may be higher than reported due to possible missing data.

## **Appendix C. School Districts by Number**

| SD# | SD Name                  |
|-----|--------------------------|
| 5   | Southeast Kootenay       |
| 6   | Rocky Mountain           |
| 8   | Kootenay Lake            |
| 10  | Arrow Lakes              |
| 19  | Revelstoke               |
| 20  | Kootenay-Columbia        |
| 22  | Vernon                   |
| 23  | Central Okanagan         |
| 27  | Cariboo-Chilcotin        |
| 28  | Quesnel                  |
| 33  | Chilliwack               |
| 34  | Abbotsford               |
| 35  | Langley                  |
| 36  | Surrey                   |
| 37  | Delta                    |
| 38  | Richmond                 |
| 39  | Vancouver                |
| 40  | New Westminster          |
| 41  | Burnaby                  |
| 42  | Maple Ridge-Pitt Meadows |
| 43  | Coquitlam                |
| 44  | North Vancouver          |
| 45  | West Vancouver           |
| 46  | Sunshine Coast           |
| 47  | Powell River             |
| 48  | Sea to Sky               |
| 49  | Central Coast            |
| 50  | Haida Gwaii              |
| 51  | Boundary                 |
| 52  | Prince Rupert            |
| 53  | Okanagan Similkameen     |

| SD# | SD Name                      |
|-----|------------------------------|
| 54  | Bulkley Valley               |
| 57  | Prince George                |
| 58  | Nicola-Similkameen           |
| 59  | Peace River South            |
| 60  | Peace River North            |
| 61  | Greater Victoria             |
| 62  | Sooke                        |
| 63  | Saanich                      |
| 64  | Gulf Islands                 |
| 67  | Okanagan Skaha               |
| 68  | Nanaimo-Ladysmith            |
| 69  | Qualicum                     |
| 70  | Alberni                      |
| 71  | Comox Valley                 |
| 72  | Campbell River               |
| 73  | Kamloops/Thompson            |
| 74  | Gold Trail                   |
| 75  | Mission                      |
| 78  | Fraser-Cascade               |
| 79  | Cowichan Valley              |
| 81  | Fort Nelson                  |
| 82  | Coast Mountains              |
| 83  | North Okanagan-Shuswap       |
| 84  | Vancouver Island West        |
| 85  | Vancouver Island North       |
| 87  | Stikine                      |
| 91  | Nechako Lake                 |
| 92  | Nisga'a                      |
| 93  | Conseil scolaire francophone |